

Summary of the Revised 2024-25 Integrated Development Plan







Contents

ACLIMATA CLANICE	
ICLM AT A GLANCE	
ontent of the IDP	1
IDP Process Plan	2
Situational analysis	3
City's Profile	
Geographical Location	
Service Delivery Programmes	
Free Basic Services	7
Health Profile	8
Vision, Mission & Strategic Goals	ç
Vision and Mission	
MCLM Revised Strategic Objectives	
Vertical Alignment	1
Localisation of the Sustainable Development Goals	
District Development Model (DDM) one plan	
Major Community Inputs incorporated into 24/25 Budget	1
Major Service Delivery Projects in 24/25 Budget	1

MCLM at a glance

u	NAME	2022	2011	CHANGE		
Ī	Total population	438 217	362 618	75 599	A	
	Young children (0-14 years)	22,9%	23,7%	-0,8%	▼	
	Working age population					
	(15-64 years)	71,2%	71,7%	-0,5%	•	
	Elderly (65+ years)	5,9%	4,6%	1,3%	A	
	Dependency ratio	40,5	39,4	1,1%	A	
	Sex ratio	102,4	104,3	-1,9%	•	
	No schooling (20+ years)	4%	4,7%	-0,7%	▼	
	Higher education (20+yrs)	13,6%	13,6%	0	-	
	Number of households	150 787	117 439	33348	A	
	Average household size	2,9	3,1	-0,20	•	
	Formal dwellings	85%	73,5%	11,5%	A	
	Flush toilets connected to sewerage	89,4%	84%	5,4%	A	
	Weekly refuse disposal service	84,8%	79,6%	5,2%	A	
	Access to piped water in the					
T. S.	dwelling	71,6%	54,8%	16,8%	A	
	Electricity for lighting	93,7%	85,9%	7,8%	A	
-						



Content of the IDP

The IDP document consists of six (6) sections which are,

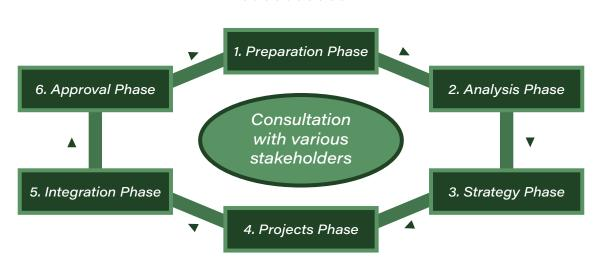
- Section 1: IDP Process Plan
 Outlines the methodology of preparing the IDP. It further provides for the timelines and framework, role players and the adoption process.
- Section 2: Situational Analysis
 This section analyses the demographics
- development(s), socioeconomic trends and institutional situations of the municipality. The section also discusses service delivery backlogs and progress on ongoing service delivery projects.
- Section 3: Strategic
 Outcomes and Inter Governmental Alignment
 It expresses MCLM's vision
 and mission as well as the
- strategic plan developed with the objective of addressing service delivery backlogs and community priorities.
- Section 4: Community
 Outreach

It stresses the role of community outreach, which includes public consultation. During this process the local community provides MCLM with inputs and priorities that inform IDPs.

- Section 5: IDP Projects
 It explains the IDP
 prioritisation model and
 projects to be undertaken
 for the next three financial
 years and in the MediumTerm Expenditure Framework
 (MTREF).
- Section 6: IDP Sectoral Plan Summaries
 It provides all annexures
 which are an essential part of
 the inclusive nature of the IDP.







The IDP cycle illustrates various phases of the planning cycle. The major phases are;

the Commnunity

IDP & Final IDP

Figure 1: Process flow incorporating community inputs

- · Preparation phase
- · Analysis phase
- Strategy phase
- Project phase
- Integration phaseApproval phase

Process flow for IDP community needs

Jul - Aug **IDP Process Plan** mmmini. Nov - Dec **IDP Community** Jun - Jul Dec - Jan **Inputs Report IDP & SDBIP** Sorting & **Approval** Analysis per area/ Department May - Jun Jan - Feb Integration of **Provincial**

May IDP Public Consultation

Figure 1.1.: Process Flow for soliciting Community Inputs as part of IDP development

department

projects integration


Mar - Apr Draft IDP

Situational Analysis

City's Profile

Historical background

Mogale City is the birthplace of humankind, the City of Human Origin. It is privileged to be the home of the 2.2-million-year-old skull of Mrs. Ples, found at the Sterkfontein Caves in the Cradle of Humankind - a UNESCO World Heritage Site.



cradle of humankind

@ world heritage site

Image: Logo of Cradle of Humankind: WHS CHK

Mogale City, City of Human Origin, is further emphasized by the discovery of the Dinaledi Chamber by Dr. Lee Berger, an anthropologist, with Wits University in 2015. Homo Naledi, an extinct species of hominin was discovered in the Rising Star Cave System. As of 10 September 2015, 1550 specimens have been extracted from the Rising Star Cave in the Cradle of Humankind Figure 3, below, shows MCLM jurisdiction area. MCLM covers an area of approximately 110 000 hectares, with Krugersdorp as the major CBD. It is accessible from all the major centres of Gauteng and North-West Province, namely Johannesburg, Pretoria, Midrand, Hartebeespoort Dam, RandWest City, and Soweto, to name but a few places.

Geographical Location

MCLM is situated at the western side of the Gauteng Province. It also forms part of the broader West Rand District Municipality, which consists of three (3) local municipalities, i.e., Randwest City, MCLM and Merafong City. MCLM is made up of the following areas:

- Kagiso, Rietvallei, Azaadville, Krugersdorp suburbs, and Munsieville
- Muldersdrift, Tarlton, Magaliesburg, Kromdraai and Hekpoort

Mogale City's strongest functional urban linkage is with the City of Johannesburg. Kagiso and Krugersdorp are primary urban complex that form part Corridor of Development in Gauteng, namely, Western Corridor. The strongest east-west transport linkages between MCLM and City of Johannesburg are along the R512 as well as the railway line. MCLM is linked to the City of Tshwane via the N14/R28 highway. (Local Government Handbook; 2015)

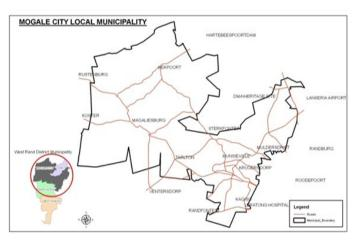


Image: Map of Mogale City Local Municipality

Service Delivery Programmes

Basic services delivery by MCLM includes, provision of potable water, sewerage, refuse removal, electricity and roads, which are the basic competency of local government. Moreover, housing is also considered a basic service delivery; however, housing delivery remains a provincial competency, led by the Provincial Department of Human Settlements.

According Figure 3:12 below to Census 22, formal housing has reduced from 75.8% in 2012 to 75.6% in 2022. Similarly, access to refuse removal has decreased from 84.0% in 2012 to 80.5% in 2022 Municipal services delivery of water, sanitation and, electricity refuse removal increased 3.8%, 3.8%, 2,9% respectively.

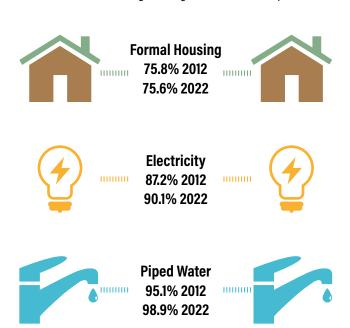




Figure 2.3: MCLM Basic service delivery 2012 and 2022

Access to housing and refuse removal need further attention for improvement. MCLM need to consider a strategic approach to improve the refuse removal programme and formalisation of informal settlements.

Provision of Electricity to informal settlements

In the recent years, through the legislative provision of Integrated National Electrification Programme (INEP), DoE, COGTA, ESKOM, and MCLM have installed electricity in some informal settlements and set to install electricity in other informal settlements. The list includes the following; Existing and planned projects to addressing access to electricity In the recent years, through the legislative provision of Integrated National Electrification Programme (INEP), DoE, COGTA, ESKOM, and MCLM have installed electricity in some informal settlements and set to install electricity in other informal settlements. The list includes the following;

Existing and planned projects to addressing access to electricity

In the recent years, through the legislative provision of Integrated National Electrification Programme (INEP), DoE, COGTA, ESKOM, and MCLM have installed electricity in some informal settlements and set to install electricity in other informal settlements. The list includes the following;

Project Name	Number of connections
Mogale city extension 23-24 Elect. of Portion 140 Rietfontein Electrification of Matshelapata Electrification of Orient	26 132 57 114
Mogale City Ext 26	59

Table: Eskom ,GDHS -West Rand , Electricity Programme Source: Eskom

Informal settlements already connected to electricity grid

Project Name	Households connected
Matshelapata,Ptn6 Vlakplaats	1311
Kagiso ext 13 phase 1	496
Ptn 45 Magaliesburg	190
Ptn 81 & 82 Magaliesburg	54
Ptn 4 Vlakdrift - Tarlton	59
Plot 89 Muldersdrift	290
Lethabong - Hekpoort	79
Plot 81 Rietfontein-Muldersdrift	184
Ptn 37 & 38 of Doorenkloof	
(Tswelopele - Magaliesburg)	97
Vlakplaats (Smokedown Tarlton)	526

Table: Informal settlement household connected with electricity Source: MCLM, Human settlements division 2024

Sustainable Development Renewable Energy

MCLM has new plans to provide sustainable renewable energy, such Waste to energy, solar energy , which allow improve energy independence and environmental protection in relation to sustainable goals. The projects include;

- 1. Mogale City Gauteng Development Zone Solar plant
- 2. Blue Waste to Energy project

Refuse removal expansion

In the past, weekly refuse removal took place only in areas of Kagiso, Rietvallei, Munsieville, Krugersdorp CBD and surrounding suburbs only. Refuse removal was expanded to areas that were previously not serviced by the municipality. A service provider has taken over collection of refuse

and to expand the service in the following areas, Kagiso, Chief Mogale, Azaadville, Munsieville, Ga- Mohale, Magaliesburg, Muldersdrift and in all rural areas of Mogale City.

Illegal dumping control

Major challenges facing MCLM is dealing with the debilitating phenomenon of littering and illegal dumping, which had made the city unsightly and the most pristine areas very unwelcoming. This requires MCLM to continue emphasizing awareness and clean-up campaigns.

MCLM has now a partnership with Department of Forestry and Fisheries to create job opportunities of up to 2000 fixed contract workers convert illegal dumping sites into community parks and urban green spaces.

Turning illegal dumping sites into usable Spaces.

 In-house model - in collaboration with municipalities (co-funded with Local Municipalities)







Images: MCLM Illegal dumping site turned to areas of opportunity



Roads and Storm-water Management

The total road network of Mogale City is 1,100 km made up of 960 km of paved roads and 140 km of gravel roads. Gravel roads are in the rural areas and with a small number of unpaved roads in the old townships. Road network can be broken down further into 100km of main arterial roads and 1000km of tertiary roads. Main arterial roads are the city-to-city roads whereas tertiary roads are roads within the built-up areas. Road resurfacing and Storm water management

The roads resurfacing programme and stormwater management has been successful in the township areas such as;

- Construction of Robin Road Extension
- Pr3: Kagiso Ext 13 Upgrade of Roads and Stormwater
- Pr4: Roads Rehabilitation and Resurfacing in Kagiso
- Pr5: Rietvallei Ext.5 Roads and Stormwater Construction
- Pr10: Rietvallei Ext.1 and Proper project

Provision of sustainable human settlements remains one of the biggest challenges of government. There was a stepped-up effort in provision of housing for the rural poor and various projects are at different stages of development, i.e. from pre-feasibility studies whilst others await township establishment approvals whereas other areas have units that are ready for occupation.

Free Basic Services

Mogale City Local Municipality introduced the Indigent Registration programme that focuses on households that qualify to receive free basic services. The municipality approved the indigent management policy which provides for free basic services that include six kilolitres of water, 50 kW/h of electricity, sanitation services, refuse removal and indigent burials as per indigent burial policy.

Households who qualify as indigent FBS are those that earn less than two combined governments' old age pension per month, which is R4210 from 01 April 2024. Currently there approximately 7000 households that are registered as indigents.

All informal settlements in MCLM received free basic water, sanitation and refuse removal services. Moreover, approximately 10 informal settlements that are connected to the grid and registered as indigent are provided 50Kw electricity.

Human Settlements

MCLM is undertaking several projects in conjunction with the Gauteng Department of Human Settlements. These projects are fully funded by the province, and in some instances, funding is through PPP arrangement or agreement with either Banks or the Housing Development Agency (HDA).

Public housing Projects:

Construction of 723 housing units at Kagiso Extension 13

The government wide Upgrading of Informal Settlements Programme (UISP) is one of the most important programmes which seeks to improve the living conditions of millions of poor people residing in cities by providing the security of tenure and access to emergency services as well as basic services for housing. UISP is mainly used for in situ upgrading of informal settlements, and in exceptional circumstances - where terrain is not suitable for human habitation owing to undermining and flooding - residents may be relocated and resettled.

It is consequently within the context of UISP that the relocation and resettlement of Tudor Shaft/ Soul City were considered by Mogale City.

Dr. Nthato Motlana Housing Development.

The approved layout plan for the township will make provision for;

- 263 erven (253 Residential 1, 9 Residential 2, Shop, Place of worship, Community Garden, Taxi rank, Market, Retention dam, Crèche, Sports ground and Public open space.
- Construction of the Wastewater Treatment plant: 95%, awaiting testing.

Dr Sefularo Rural Housing Development

The approved layout plan for the township will make provision for 212 erven (190 Residential, 16 Municipal use, Special use, crèche and a park. Water and sewer reticulation programme:

- Water reticulation: 95%
- Sewer reticulation: 95%
- Construction of the Wastewater Treatment plant: 70%
- Water Storage: 76%

Munsieville Ext 9

- Installation of infrastructure services has been completed & closed.
- Province has submitted building plans and are pending approval due to the outstanding QA approval from the GDHS and site development plan form the PRT.
- The project is in the procurement process.

Brickvale Human Settlements Initative

The total size of the property is 130 hectares. The breakdown of the development is as follows:

- 12,9 ha for road surfaces
- 7,6 ha for schools; (2.8 for primary school and 4,8 for secondary inclusive of 1,8 for sport field);
- 1,0 ha for a clinic
- 6,4 ha for a park
- 4,0 ha for business
- 72 ha for residential 1 development (RDP)
- 24 ha for residential 2 development
- Top Structure: 2282 serviced stands, targeted for 2019/20
 - 1. 1011 foundations
 - 2. 568 wall plates
 - 3. 286 roofs
- An amount of R4, 5 million was transferred to MCLM in March 2021 for the completion of the bulk services.
- A practical completion certificate for Bulk Sewer has been submitted by the contractor and MCLM has accepted it with reservations together with Pump station snag list.

Local Economic development Projects

Tourism Development

Krugersdorp Game Reserve (KGR) in terms of Treasury Regulation 16 will be registered as a possible Public Private Partnership (PPP) Project with the National Treasury PPP Unit. The KGR precinct will be upgraded and refurbished for commercialization in various phases.

Phase 1: Upgrade, management, and effective commercialization of the 1200 hectors of the Krugersdorp Game Reserve which includes the lodge with restaurant, accommodation, conference facility and Caravan Park

EkasiLab

eKasiLabs is implemented in partnership with the Innovation Hub (an

agency of the Provincial Department of Economic Development). The purpose of establishing the eKasi Labs programme is to take innovation to the people by establishing co-creation and innovation spaces in the townships, where local communities are able to access the services and facilities that are offered at The Innovation Hub.

Chamdor Automotive Hub

The City in partnership with Gauteng Growth and Development Agency (GGDA) and the Automotive Industry Development Centre (AIDC) (both agencies of the Provincial Department of Economic Development) is establishing an Automotive Hub at Chamdor Training Centre. Ten workshops have been renovated by GGDA to a tune of R18.5 million. The AIDC will be installing high tech equipment to a value of R4 million. The hub will provide technical skills, mentorship and well-equipped working facilities to the SMMEs in the automotive sector. During the renovations, 15 SMMEs were sub-contracted and 50 local jobs were created.

Munsieville Industrial Park

Munsieville Industrial Park is part of the project for Township Economic Revitalisation in MCLM. The park will target SMMEs in the light manufacturing sector.

The construction phase has been completed. Currently the contractor is dealing with the snag list and increasing the electricity supply to the park.

Health Profile

MCLM health profile may include the access to the health services, such as access to health facilities, life expectancy, morbidity, and major causes of mortality.

Health Facilities

There are 18 clinics, and 2 public hospitals which are Leratong and Yussuf Dadoo, as well as one Sterkfontein psychiatric hospitals in MCLM. The 18 clinics throughout MCLM provide primary care to all residents of the city.



Vision, Mission & Strategic Goals

Vision and Mission

MCLM vision and mission that is intended to be guiding principles for the long-term, medium- and short-term plan is a built from vision of April 2019 and confirmed in a strategic planning session of 2024.

Vision

The city conceptualises a vision that would drive the vision for MCLM. As local government is in the forefront of government service delivery, MCLM vision is aimed at effective implementation of the idea. Thus, MCLM adopted vision is;

"Quality service delivery for all in a prosperous Mogale City"

Mission

The principles of providing a quality service delivery is driven by the mission to realise the vision. In this case the mission is;

"To provide sustainable municipal services for improved quality of life for Mogale City communities"

MCLM Revised Strategic Objectives

- MCLM Strategic objective 1: Basic Service Delivery
- MCLM Strategic objective 2: Local Economic Development
- MCLM Strategic objective 3: Accountable Governance is links with
- MCLM Strategic Objective 4. Community Participation

Vision Quality service delivery for all in a prosperous Mogale City Mission To provide sustainable municipal services for improved quality of life for Mogale City communities **Basic Service Local Economic Good Governance** Institutional **Municipal Financial** Viability **Delivery** Development and Community **Development and Transformation Participation** Infrastructure Economic Development 1 -Leadership (Political Prevention of Irregular **Development Services** Services **Participation Structures** and Administrative) Expenditure Community Integrated Public Participation/ Corporate Governance Effective Consequence **Development Services Development Services** Consultation/ **Business Process** Management Integrated Special Investment **Enhanced Revenue** Engagement Management Environmental Programme **Local Government** Resource Management Collection and Debt Economic Services Accountability **Management Services Project and Programme** Recovery (Oversight Feedback, Management Reporting Compliance) Improved Audit **Opinions** Ethics and Anti-**Processes** Structures **Systems** Resources **VALUES Ethics** Proactivity **Passion** Responsiveness Assertiveness





Vertical Alignment Localisation of the Sustainable Development Goals

MCLM is one of the municipalities that are nominated to Localisation of

United Nations Sustainable Development Goals.

These goals are outlined below, as 17 SDGs which Country Reports are development by the signatories.

SUSTAINABLE GALS DEVELOPMENT GALS




































Image: UN Sustainable development goals

Sustainable Development Goals (SDGs) will guide the future course of economic and social development on the planet (2016 - 2030). Sustainable development occurs when there is Equilibrium between three components: environmental sustainability, economic sustainability and socio-political sustainability. Unlike MDGs, SDGs will be driven through partnerships between governments, civil society, and the private sector.

MCLM Voluntary Local Review Report

Localisation of the SDGs is referred to as Voluntary Local Review. Preparation of the MCLM Voluntary Review Report has been with the assistance of following organisations.

- SALGA.
- African Monitor Network, (NGOs group)
- National COGTA,
- United Nations Development Programme UNDP.

MCLM has prepared a draft report for public consultation. The draft reports has highlights include the following;

MCLM been selected as one of the ten municipalities to be feature in

the national report SDGs Report.

- MCLM has chosen 3 core municipal mandate SDG goals that include;
 - SDGs 6, 7 and 11
- Stakeholder consultation of interested parties.

Submission of the draft Report for submission to SALGA and COGTA.

District Development Model (DDM) one plan

MCLM has being an active participant in the DDM of the West Rand since 2021 conceptual report. The second draft of the DDM in 2024, MCLM has also participated in through the IDP division. Several draft catalytic projects in the space of MCLM have been proposed in the DDM. The projects include;

- 1. Human Settlement: Leratong Smart City. Brickvallei
- 2. Langley Waste Water Treatment Works
- 3. N14 Pineheaven Interchange and
- 4. Krugersdorp Game Reserve

Additional projects will be included as the programme expands.



Major Community Inputs incorporated into 24/25 Budget

Following the public participation meeting MCLM departments use the collected inputs and prioritised into urgent needs that would be provided as follows,

- 1. 2024/25 needs immediate budget allocation
- 2. 2025/26 needs medium term budget
- 3. 2026/27 needs budget considerations in a long term

The table below outlines the prioritised inputs that are included in the 2024/25 budget immediately after the community inputs received at the Roadshows and sector meetings from 09 April to 16 May 2024.

Community need (inputs	IDP Priority Level	Area	Department	Project/Item	Budget (R) 2024/2025	Budget (R) 2025/2026	Budget (R) 2026/2027
Kenmare-Kloof Fencing	Urgent/ immediately	Ward 18	CDS	IEM-Fencing Kenmare Kloof	1,000,000	-	-
Grass-cutting, parks upkeep and removal of invasive plants	Urgent/ immediately	All	IEM	Grass Cutting	5,571,969	5,683,408	5,797,076
Skip bins for informal settlements	Urgent/ immediately	Ward 30 & 32	IEM	IEM-Skip Bins	500,000	-	-
Removal of illegal dumps	Urgent/ immediately	All	IEM	Rental: Earthmoving Equipment	4,277,391	4,362,939	4,450,198
EPWP hiring	Urgent/ immediately	Ward 3	EDS	Casual labour: EPWP	3,001,000	530,000	561,800
Streetlights Traffic lights maintenance	Urgent/ immediately	All	IDS	Electricity: Street Lighting	7,051,386	7,233,808	7,422,362
Provision of 240 litre bins	Urgent/ immediately	All	IEM	Purchase & distribution of 240 litre bins	3,213,000	3,405,780	3,610,127
Road markings	Urgent/ immediately	All	CDS	Road signs	178,032	186,400	195,534
Traffic signs	Urgent/ immediately	All	CDS	Notices & Road marking	399,653	418,437	438,941
Rehabilitation of roads & speed calming measures	Urgent/ immediately	All	CDS	IDS-Pr4: Roads Rehabilitation And Resurfacing In Kagiso And Krugersdorp West	15,000,000	10,000,000	10,000,000
Maintenance of gravel roads	Urgent/ immediately	All	IDS	Gravel road- network maintenance	4, 813, 611	4, 909, 883	5, 008, 081
Maintenance of tarred roads	Urgent/ immediately	All	IDS	Road infrastructure maintenance	5,420,486	5,528,896	5,639,474

Major Service Delivery Projects in 24/25 Budget

2024/2025 Service Delivery Projects	Proposed Original 24/25	Proposed Original 25/26	Proposed Original 25/2
CDS-Purchasing of Library Furniture & Equipment_Ls_01	579 693	1 007 678	1 027 831
CDS-Purchase of information resources	500 000	525 000	535 5000
CDS-Refurbishment of Krugersdorp Museum	8 291 848	-	-
CDS-Construction of Ga Mogale Sports Complex	5 000 000	-	-
EM-Luipaardsvlei Landfill Site_Wm	31 229 898	36 229 898	46 229 898
EM-Skip Bins_Wm	500 000		
DS-Sinqobile 132/11Kv3X20 Mva New Substation_EDS	15 000 000	20 000 000	
DS-Electricity BULK CONNECTIONS EDS	15 000 000	15 000 000	16 000 000
DS-Electricity SMALL CONNECTIONS EDS	7 455 282	7 604 388	7 756 475
DS-Refurbishment Infrastructure in Chamdor	18 584 600	13 458 100	3 304 000
DS-Replacement of Aged Water Pipelines_PWDS	28 236 042	28 236 042	-
DS-Smart Conventional Water Meters_PWDS_Ws	10 000 000	5 000 000	5 000 000
OS-Upgrade Robert Broom Drive Widening_Rs	11 000 000	5 000 000	-
OS-Pr4: Roads Rehabilitation & Resurfacing in Kagiso		10 000 000	10 000 000
nd Krugersdorp West_Rs	15 000 000	15 000 000	10 000 000
OS-Pr10: Rietvallei Ext.1 and Proper_Rs	15 000 000	10 000 000	10 000 000
OS-Pr5: Rietvallei Ext.5 and Roads and Stormwater_Rs	20 000 000	10 000 000	10 000 000
OS-Pr3: Kagiso Ext.13 Roads and Stormwater_Rs	10 000 000	41 007 976	-
S-Flip Human WWTW Refurbishment	41 007 976	30 755 982	
OS-Percy Steward WWTW Refurbishment	30 755 982		
SS-Data Center Infrastructure_ICT	3 000 000	-	-
DS-Installation of book security system (RFID PILOT)_LS	380 000	7 696 900	10 000 000
OS-Analog to Digital Meter Replacement_EDS	7 354 400	-	-
M-Fencing of Kenmare Kloof	1 000 000	-	-
OS-IDC Training Centre Substation_EDS	800 000		
OS-Muldersdrift 80ml New Reservoir	3 000 000		
	298 675 721	256 521 963	129 853 705





